

# REPRESENTATION CHALLENGES

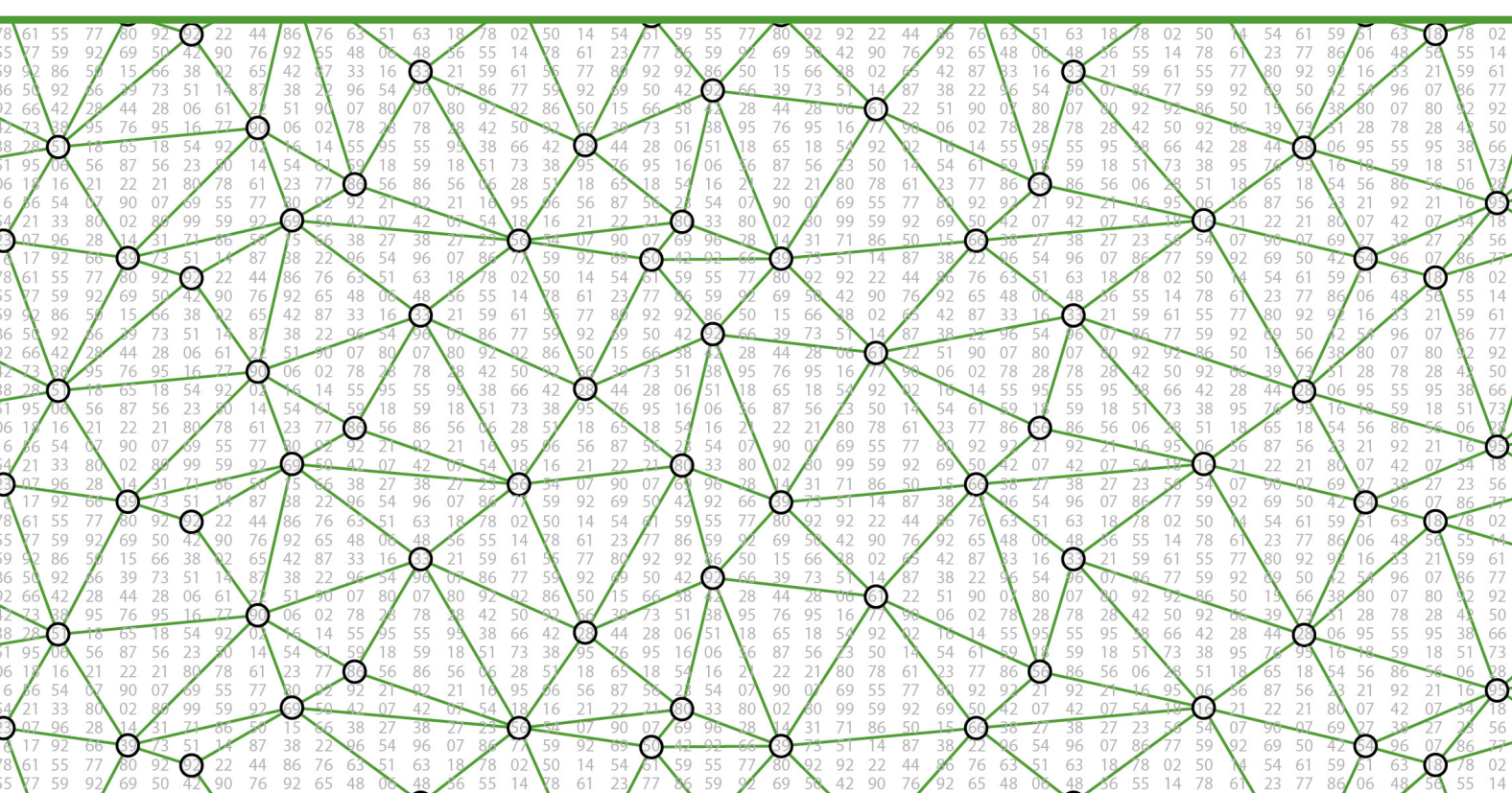
## New Frontiers of AR and AI Research for Cultural Heritage and Innovative Design

edited by

Andrea Giordano

Michele Russo

Roberta Spallone



FrancoAngeli OPEN ACCESS

disegno

director Francesca Fatta

The Series contains volumes of the proceedings of the annual conferences of the Scientific Society UID – Unione Italiana per il Disegno and the results of international meetings, research and symposia organised as part of the activities promoted or patronised by UID. The topics concern the Scientific Disciplinary Sector ICAR/17 Drawing with interdisciplinary research areas. The texts are in Italian or in the author's mother tongue (French, English, Portuguese, Spanish, German) and/or in English. The international Scientific Committee includes members of the UID Scientific Technical Committee and numerous other foreign scholars who are experts in the field of Representation.

The volumes of the series can be published either in print or in open access and all the authors' contributions are subject to double blind peer review according to the currently standard scientific evaluation criteria.

## Scientific Committee

Marcello Balzani *Università di Ferrara*  
Paolo Belardi *Università di Perugia*  
Stefano Bertocci *Università di Firenze*  
Carlo Bianchini *Sapienza Università di Roma*  
Massimiliano Ciammaichella *Università IUAV di Venezia*  
Enrico Cicalò *Università di Sassari*  
Mario Docci *Sapienza Università di Roma*  
Edoardo Dotto *Università di Catania*  
Maria Linda Falcidieno *Università di Genova*  
Francesca Fatta *Università degli Studi Mediterranea di Reggio Calabria*  
Andrea Giordano *Università di Padova*  
Elena Ippoliti *Sapienza Università di Roma*  
Alessandro Luigini *Libera Università di Bolzano*  
Francesco Maggio *Università di Palermo*  
Caterina Palestini *Università di Chieti-Pescara*  
Rossella Salerno *Politecnico di Milano*  
Alberto Sdegno *Università di Udine*  
Roberta Spallone *Politecnico di Torino*  
Graziano Mario Valenti *Sapienza Università di Roma*  
Chiara Vernizzi *Università di Parma*  
Ornella Zerlenga *Università della Campania Luigi Vanvitelli*

## Members of foreign structures

Marta Alonso *Universidad de Valladolid, ETS Arquitectura - Spagna*  
Atxu Amann y Alcocer *ETSAM Universidad de Madrid (UPM) - Spagna*  
Matthew Butcher *UCL Bartlett School of Architecture - Inghilterra*  
Eduardo Carazo *Universidad de Valladolid - Spagna*  
João Cabeleira *Universidade do Minho Escola de Arquitectura: Guimarães, Braga, Portugal*  
Alexandra Castro *Faculdade de Arquitetura da Universidade do Porto - Portogallo*  
Angela Garcia Codoner *Universidad Politécnica de Valencia - Spagna*  
Pilar Chías *Universidad de Alcalá - Spagna*  
Noelia Galván Desvaux *Universidad de Valladolid, ETS Arquitectura - Spagna*  
Pedro Antonio Janeiro *Universidade de Lisboa - Portogallo*  
Gabriele Pierluisi *Ecole nationale supérieure d'architecture de Versailles*  
Jörg Schröder *Leibniz Universität Hannover*  
Carlos Montes Serrano *Universidad de Valladolid - Spagna*  
Jousé Antonio Franco Taboada *Universidade da Coruña - Spagna*  
Annalisa Viati Navone *Ecole nationale supérieure d'architecture de Versailles*



This volume is published in open access format, i.e. the file of the entire work can be freely downloaded from the FrancoAngeli Open Access platform (<http://bit.ly/francoangeli-oa>). On the FrancoAngeli Open Access platform, it is possible to publish articles and monographs, according to ethical and quality standards while ensuring open access to the content itself. It guarantees the preservation in the major international OA archives and repositories. Through the integration with its entire catalog of publications and series, FrancoAngeli also maximizes visibility, user accessibility and impact for the author.

Read more:

[http://www.francoangeli.it/come\\_pubblicare/pubblicare\\_19.asp](http://www.francoangeli.it/come_pubblicare/pubblicare_19.asp)

Readers who wish to find out about the books and periodicals published by us can visit our website [www.francoangeli.it](http://www.francoangeli.it) and subscribe to our "Informatemi" (notify me) service to receive e-mail notifications.

# REPRESENTATION CHALLENGES

New Frontiers of AR and AI Research for  
Cultural Heritage and Innovative Design

edited by

Andrea Giordano

Michele Russo

Roberta Spallone

**FrancoAngeli** OPEN  ACCESS



#### Scientific Committee

Violette Abergel  
MAP UMR 3495 CNRS/MC, Marseille

Salvatore Barba  
Università degli Studi di Salerno

Marco Giorgio Bevilacqua  
Università degli Studi di Pisa

Stefano Brusaporci  
Università degli Studi dell'Aquila

Pilar Chías  
Universidad de Alcalá

Francesca Fatta  
Università degli Studi di Reggio Calabria

Andrea Giordano  
Università degli Studi di Padova

David Lo Buglio  
Université Libre de Bruxelles

Alessandro Luigini  
Libera Università di Bolzano

Michele Russo  
Sapienza Università di Roma

Cettina Santagati  
Università degli Studi di Catania

Alberto Sdegno  
Università degli Studi di Udine

Roberta Spallone  
Politecnico di Torino

Victoria Szabo  
Duke University

#### Scientific Coordination

Andrea Giordano  
Università di Padova

Michele Russo  
Sapienza Università di Roma

Roberta Spallone  
Politecnico di Torino

#### Editorial Committee

Giulia Flenghi  
Sapienza Università di Roma

Fabrizio Natta  
Politecnico di Torino

Michele Russo  
Sapienza Università di Roma

ISBN printed edition: 9788835127307

ISBN digital edition: 9788835141945

#### Peer Reviewers

Marinella Arena  
Università Mediterranea di Reggio Calabria

Salvatore Barba  
Università di Salerno

Marco Giorgio Bevilacqua  
Università di Pisa

Cecilia Bolognesi  
Politecnico di Milano

Stefano Brusaporci  
Università dell'Aquila

Francesca Fatta  
Università Mediterranea di Reggio Calabria

Andrea Giordano  
Università di Padova

Massimo Leserri  
Università di Napoli "Federico II"

Stefania Landi  
Università di Pisa

Massimiliano Lo Turco  
Politecnico di Torino

Alessandro Luigini  
Libera Università di Bolzano

Pamela Maiezza  
Università dell'Aquila

Domenico Medati  
Università Mediterranea di Reggio Calabria

Cosimo Monteleone  
Università di Padova

Michele Russo  
Sapienza Università di Roma

Cettina Santagati  
Università di Catania

Alberto Sdegno  
Università di Udine

Roberta Spallone  
Politecnico di Torino

Marco Vitali  
Politecnico di Torino

The texts as well as all published images have been provided by the authors for publication with copyright and scientific responsibility towards third parties. The revision and editing is by the editors of the book.

#### Patronage



Cover image: Michele Russo

Copyright © 2022 by FrancoAngeli s.r.l., Milano, Italy.

This work, and each part thereof, is protected by copyright law and is published in this digital version under the license *Creative Commons Attribution-NonCommercial-NoDerivatives 4.0 International* (CC BY-NC-ND 4.0)

By downloading this work, the User accepts all the conditions of the license agreement for the work as stated and set out on the website  
<https://creativecommons.org/licenses/by-nc-nd/4.0>

7

*Francesca Fatta*  
Preface

9

*Andrea Giordano, Michele Russo, Roberta Spallone*  
Representation Challenges: Searching for New Frontiers of AR and AI Research

## Keynote Lectures

21

*Pilar Chías, Tomás Abad, Lucas Fernández-Trapa*  
AR Applications: Wayfinding at Health Centres for Disabled Users

29

*Roberto D'Autilia*  
Cultural Heritage between Natural and Artificial Intelligence

35

*Francesca Matrone*  
Deep Semantic Segmentation of Cultural Built Heritage Point Clouds: Current Results, Challenges and Trends

47

*Camilla Pezzica*  
Augmented Intelligence In Built Environment Projects

55

*Gabriella Caroti, Andrea Piemonte, Federico Caprioli, Marco Cisaria, Michela Belli*  
"Divina!" a Contemporary Statuary Installation

## AR&AI Heritage Routes and Historical Sources

65

*Marinella Arena, Gianluca Lax*  
St. Nicholas of Myra: Reconstruction of the Face between Canon and AI

73

*Greta Attademo*  
Perspective Paintings of Naples In Augmented Reality

81

*Flaminia Cavallari, Elena Ippoliti, Alessandra Meschini, Michele Russo*  
Augmented Street Art: a Critical Contents and Application Overview

89

*Giuseppe D'Acunzio, Maddalena Bassani*  
The via Annia in Padua: Digital Narratives for a Roman Consular Road

97

*Marco Fasolo, Laura Carlevaris, Flavia Camagni*  
Perspective Between Representation and AR: the Apse of the Church of St. Ignatius

105

*Eric Genevois, Lorenzo Merlo, Cosimo Monteleone*  
Filippo Farsetti and the Dream of a Drawing Academy in Venice

113

*Sara Morena, Angelo Lorusso, Caterina Gabriella Guida*  
AR to Rediscover Heritage: the Case Study of Salerno Defense System

121

*Fabrizio Natta, Michele Ambrosio*  
AR for Demolished Heritage: the First Italian Parliament in Turin

129

*Alessandra Pagliano*  
Between Memory and Innovation: Murals in AR for Urban Requalification in Anagni (SA)

137

*Barbara E. A. Piga, Gabriele Stancato, Marco Boffi, Nicola Rainisio*  
Representation Types and Visualization Modalities in Co-Design Apps

145

*Paola Puma, Giuseppe Nicastro*  
Media Convergence and Museum Education in the EMODEM Project

153

*Giorgio Verdiani, Pablo Rodriguez-Navarro, Ylenia Ricci, Andrea Pasquali*  
Fragments of Stories and Arts: Hidden and not so Hidden Stories

161

*Ornella Zerlenga, Rosina Iaderosa, Marco Cataffo, Gabriele Del Vecchio, Vincenzo Cirillo*  
Augmented Video-Environment for Cultural Tourism

## AR&AI Classification and 3D Analysis

171

*Salvatore Barba, Lucas Matias Gujski, Marco Limongiello*  
Supervised Classification Approach for the Estimation of Degradation

179

*Giorgio Buratti, Sara Conte, Michela Rossi*  
Proposal for a Data Visualization and Assessment System to Rebalance Landscape Quality

187

*Devid Campagnolo*  
Point Cloud Segmentation for Scan to BIM: Review of Related Techniques

195

*Valeria Croce, Sara Taddeucci, Gabriella Caroti, Andrea Piemonte, Massimiliano Martino, Marco Giorgio Bevilacqua*  
Semantic Mapping of Architectural Heritage via Artificial Intelligence and H-BIM

203

*Giuseppe Di Gregorio, Francesca Condorelli*  
3DLAB SICILIA and UNESCO-VR. Models for Cultural Heritage

211

*Sonia Mollica*  
Connection & Knowledge: from AR to AI. The Case of Sicilian Lighthouses

219  
*Andrea Rolando, Domenico D'Uva, Alessandro Scandiffio*  
Image Segmentation Procedure for Mapping Spatial Quality of Slow Routes

227  
*Andrea Tomalini, Edoardo Pristeri*  
Real-Time Identification of Artifacts: Synthetic Data for AI Model

## AR&AI Museum Heritage

237  
*Fabrizio Agnello, Mirco Cannella, Marco Geraci*  
AR/VR Contextualization of the Statue of Zeus from Solunto

245  
*Paolo Belardi, Valeria Menchetelli, Giovanna Ramaccini, Camilla Sorignani*  
MAD Memory Augmented Device: a Virtual Museum of Madness

253  
*Massimiliano Campi, Valeria Cera, Francesco Cutugno, Antonella di Luggo, Paolo Giulierini, Marco Grazioso, Antonio Origlia, Daniela Palomba*  
Virtual Canova: a Digital Exhibition Across MANN and Hermitage Museums

261  
*Maria Grazia Cianci, Daniele Calisi, Stefano Botta, Sara Colaceci, Matteo Molinari*  
Virtual Reality in Future Museums

269  
*Fausta Fiorillo, Simone Teruggi, Cecilia Maria Bolognesi*  
Enhanced Interaction Experience for Holographic Visualization

277  
*Isabella Friso, Gabriella Liva*  
The Rooms of Art. The Virtual Museum as an Anticipation of Reality

285  
*Massimiliano Lo Turco, Andrea Tomalini, Edoardo Pristeri*  
IoT and BIM Interoperability: Digital Twins in Museum Collections

293  
*Davide Mezzino*  
AR and Knowledge Dissemination: the Case of the Museo Egizio

301  
*Margherita Pulcrano, Simona Scandurra*  
AR to Enhance and Raise Awareness of Inaccessible Archaeological Areas

309  
*Francesca Ronco, Rocco Rolli*  
VR, AR and Tactile Replicas for Accessible Museums. The Museum of Oriental Art in Turin

317  
*Alberto Sdegno, Veronica Riavis, Paola Cochelli, Mattia Comelli*  
Virtual and Interactive Reality in Zaha Hadid's Vitra Fire Station

325  
*Luca J. Senatore, Francesca Porfiri*  
Storytelling for Cultural Heritage: the Lucrezio Menandro's Mithraeum

333  
*Marco Vitali, Valerio Palma, Francesca Ronco*  
Promotion of the Museum of Oriental Art in Turin by AR and Digital Fabrication: Lady Yang

## AR&AI Building Information Modeling and Monitoring

343  
*Fabrizio Banfi, Chiara Stanga*  
Reliability in HBIM-XR for Built Heritage Preservation and Communication Purposes

351  
*Rachele A. Bernardello, Paolo Borin, Annalisa Tiengo*  
Data Structure for Cultural Heritage. Paintings from BIM to Social Media AR

359  
*Daniela De Luca, Matteo Del Giudice, Anna Osello, Francesca Maria Ugliotti*  
Multi-Level Information Processing Systems in the Digital Twin Era

367  
*Elisabetta Doria, Luca Carcano, Sandro Parrinello*  
Object Detection Techniques Applied to UAV Photogrammetric Survey

375  
*Maria Linda Falcidieno, Maria Elisabetta Ruggiero, Ruggero Torti*  
Information and Experimentation: Custom Made Visual Languages

383  
*Andrea Giordano, Alberto Longhin, Andrea Momolo*  
Collaborative BIM-AR Workflow for Maintenance of Built Heritage

391  
*Valerio Palma, Roberta Spallone, Luca Capozucca, Gianpiero Lops, Giulia Cicone, Roberto Rinauro*  
Connecting AR and BIM: a Prototype App

399  
*Fabiana Raco, Marcello Balzani*  
Built Heritage Digital Documentation Through BIM-Blockchain Technologies

407  
*Colter Wehmeier, Georgios Artopoulos, Federico Mario La Russa, Cettina Santagati*  
Scan-To-Ar: from Reality-Capture to Participatory Design Supported by AR

## AR&AI Education and Shape Representation

417  
*Raffaele Argiolas, Vincenzo Bagnolo, Andrea Pirinu*  
AR as a Tool for Teaching to Architecture Students

425  
*Giulia Bertola, Alessandro Capalbo, Edoardo Bruno, Michele Bonino*  
Architectural Maquette. From Digital Fabrication to AR Experiences

433  
*Michela Ceracchi, Giulia Tarei*  
The Renewed Existence in AR of Max Brückner's Lost Paper Polyhedra

441  
*Serena Fumero, Benedetta Frezzotti*  
Using AR Illustration to Promote Heritage Sites: a Case Study

449  
*Francisco M. Hidalgo-Sánchez, Gabriel Granado-Castro, Joaquín María Aguilar-Camacho, José Antonio Barrera-Vera*  
SurveyingGame: Gamified Virtual Environment for Surveying Training

457  
*Javier Fco. Raposo Grau, Mariasun Salgado de la Rosa, Belén Butragueño Díaz-Guerra, Blanca Raposo Sánchez*  
Artificial Intelligence. Graphical and Creative Learning Processes

# AR/VR Contextualization of the Statue of Zeus from Solunto

Fabrizio Agnello  
Mirco Cannella  
Marco Geraci

## *Abstract*

The aim of the research is to test how VR and AR technologies can contribute to a virtuous reconnection between the museums, where archaeological works of art are exhibited, and the sites where these works come from. The connection between the museum and the site will be operated with panoramic images generated with SfM photogrammetric tools; these images will set up a twofold reconnection: i) between the work of art and the building where it was hosted; ii) between the building and the site, with the landscape around. The connection between the site and the museum will be operated with Augmented Reality, through the visualization on site of the works of Art exhibited in the archaeological museum.

The case study is the giant statue of Zeus, today exhibited at the archaeological museum A. Salinas of Palermo; the statue was found in the site of Solunto, a Roman town located 20 km east of Palermo.

## *Keywords*

statue of Zeus, augmented reality, panoramic images, Museum Salinas, Solunto.



## Introduction

In the past two decades digital technologies have been successfully used for the documentation, visualization and dissemination of Cultural Heritage. Laser scanners and SfM photogrammetry are today widely used and the digital twins of works of art and architecture provide the reference for actual restorations and virtual reconstructions.

Archaeology is one of the privileged subjects of researches on digital technologies for Cultural Heritage; hundreds of ancient buildings have revived thanks to digital survey and representation; some of these have become the virtual set for well-known movies as *Gladiator* and *Troy*.

This study aims at testing the use of digital technologies for the contextualization, in their original location, of archaeological works of art today exhibited in museums.

The pioneering and reference work for all researches aiming at this purpose is no doubt the short film *Parthenon*, realized by a multidisciplinary team led by the Canadian computer engineer and researcher Paul Debevec; the film is centred on the contextualization of the marble statues of the Parthenon, today exhibited at the British Museum of London, in their original location in the Acropolis of Athens [Debevec et al. 2003].

Even if almost 20 years have passed and the technology has moved far away, the film of Debevec keeps its fascination and can be considered an utmost result of the use of digital technologies for the knowledge and dissemination of Cultural Heritage.

In the first decade of this millennium a campaign of researches focused the temple C of Selinunte and some of its metopes exhibited at the archaeological museum of Palermo. Amici and Marconi worked on the reconstruction of the temple and its decoration; the project LandLab, soon after promoted by the University of Lecce and the Canadian NRC, achieved a high resolution digitization of the metopes from Temple C and E exhibited in the Metope Hall in the museum of Palermo. The video titled *The metopes of Selinunte* was awarded in different scientific events, but the contextualization of these metopes was not the focus of the research [Beraldin et al. 2003].

In the years that followed the research moved to explore digital solutions for the on-site and real time visualization of virtual reconstructions, using both AR and VR solutions.

Before the latest technological developments have made AR an effective tool for the visualization of Cultural Heritage, the experiments on the contextualization of lost buildings were mainly developed with panoramic images.

A pioneering work in this area of research is the *Cluny* project developed in 2012; the textured reconstruction model of the Cathedral of Cluny was used for the realization of a panoramic image. A customized display, placed on the point of view of the panoramic image, allowed the navigation of the reconstruction model of the church and the contemporary match between the displayed image and the site where the Cathedral was once sited. The match between the few fragments on site and the image of the reconstructed model resulted effective and fascinating [Landrieu et al. 2012].

At a later stage panoramic images were used for the on-site visualization of the virtual reconstructions of some Greek temples and buildings of Siracusa in their original context [Gabbellone 2015].

The main limitations in the use of panoramic image for the purpose of on-site visualization of digital contents, is the link to a fixed point of view and the mismatch between the environmental light depicted in the image and the light on site at the moment when the user displays the image.

The link to a fixed point of view could be a problem especially in open sites, where the identification of a point on the ground could be puzzling for visitors.

Augmented Reality has been, for a long time, a marker based technology; digital objects were linked to flat patterned surfaces and appeared only if the marker was framed by the camera of the device. It is easy to see that this limitation has been a great obstacle for the use of Augmented Reality for the visualization of buildings in their original context.

The research work of G. Reitmayr and T. Drummond of the University of Cambridge led in 2006 to an important contribution for the use of augmented reality in urban spaces, with

the development of the first markerless system based on the recognition of environmental features [Reitmayr et al. 2006].

From that time on, many research centres have hardly worked for the development and improvement of markerless-based AR; in 2016 the Anglo-Japanese Kudan Computer Vision has developed innovative solutions that use the SLAM (visual Simultaneous Localization And Mapping) technology to track the position of a mobile device inside a specific environment; at the same time Microsoft developed HoloLens, an advanced head-mounted display featuring semi-transparent visors that allow virtual elements to be superimposed to the real environment.

To date, the most widely adopted solutions are based on Google's ARCore technologies, an evolution of the 2016 Tango project, and on Apple's ARKit technology; both platforms allow the development of augmented reality applications compatible with a wide range of mobile devices.

In 2016 Google's *Tango* project has been tested by the Department of Culture del Progetto of the IUAV University of Venice for the contextualization, in their original location, of architectural fragments exhibited in the Cité de l'Architecture et du Patrimoine in Paris, one of the most important museums fully dedicated to architecture and monumental heritage. The research presented in this paper aims at evaluating the use of digital surveying and representation tools for the contextualization of an archaeological work of art, today exhibited in a museum, in the building and site where it was originally located. The contextualization is developed both for visitors of archaeological sites and for visitors of museums.

This proposed workflow aims at creating a virtuous double link between museums and sites, that aims at inspiring people who visit the museum to go and visit the sites where the works of art were once located; symmetrically, the on-site contextualization of works of art can stimulate visitors to go and examine the real piece in the museum [1].

## The Case Study

The case study is the giant statue of Zeus today exhibited in the archaeological museum A. Salinas of Palermo; the statue was found in the site of a sanctuary in Solunto, a Hellenistic Roman town located 20 km east of Palermo.

The sanctuary, located at the south eastern corner of the theatre, is made of two rectangular rooms divided by a wall; each room is terminated by a niche where the remains of stairs are visible. The chronicles of the late 19th century excavations [2] locate the fragments of a colossal statue of Zeus in an area close to these rooms, but later studies proposed the location of the statue in the southern room.

Lo Faso reports that the fragments of the statue were reassembled by the sculptor Valerio Villareale [Lo Faso 1831]. The original fragments included the head and the right feet, but visitors at the archaeological museum envision the statue as a whole, since the work of Villareale is perceived only by experts.

The statue, 2.7m high, is today located on a pedestal 0.9m high in a niche opening onto the northern wing of the portico that delimits the biggest courtyard of the Archaeological Museum of Palermo "Antonio Salinas", once convent of the religious order of Saint Philip Neri.

## Proposed Methodology

Surveying was developed with laser scanning and SfM photogrammetric methods. SfM photogrammetry was used to build up the textured mesh models of the surveyed elements and scenes; laser scanning point clouds provided the reference for the orientation and scaling of photogrammetric models.

The first step of the surveying process addressed the statue of Zeus in the archaeological museum of Palermo: 256 photos were taken with the aid of a high tripod, in order to reach the top of the head; six scans from the ground provided the documentation




Fig. 1. The statue of Zeus surveyed.



Fig. 2. The sanctuary: Survey and panoramic image.

of a good percentage of the visible surfaces (Fig. 1). The location of the statue did not facilitate the acquisition of scans and photos and the back face could not be documented. The second step of the surveying process, developed on site, addressed the documentation of the ruins of the two halls of the sanctuary. 500 photos allowed the photogrammetric generation of a textured mesh model; the photogrammetric model was scaled and oriented with the coordinates of points taken from the laser scans.

A second set of photographic images was taken on site with the aid of a camera fixed onto a Nodal Ninja mechanical bracket, supported by a tripod. The use of the Nodal Ninja bracket, when properly executed, allows to fix the point of view of the images and thus support their stitching and the creation of a panoramic image. The images can be stitched with dedicated software tools, but in this research panoramic images have been processed with a SfM photogrammetric tool capable of managing the orientation of images taken from a single point of view [3], stitch the images and export the panoramic view.

The images were uploaded in the photogrammetric project and were stored in a dedicated folder classified as "Station" Folder; the software assumes that all images stored in a "station" folder share the same point of view.

The images from the "station" folder and the standard images were aligned at once and then scaled and oriented (Fig. 2). The advantage provided by photogrammetric stitching is the calculation of the coordinates of the point of view of the images taken with the Nodal Ninja bracket. These coordinates are obviously referred to the reference coordinate system of the laser scanning point clouds.

The photogrammetric tool allows to export the coordinates of the points of view of the cameras loaded into the project and the Euler angles that fix the direction of the shooting axe; the coordinates of the cameras loaded in the "station" folder, as expected, result invariant.

Having solved the problem of calculating the position of the centre of the panoramic im-




Fig. 3. Alignment of corresponding panoramic images.



Fig. 4. The site displayed in the museum.

age in a surveyed scene, the final question is the orientation of this image, i.e. the rotation around the z-axis that makes the matching between the image and the surveyed scene. The photogrammetric process provides the orientation of the panoramic image as well; the image can therefore be mapped onto a sphere and does not demand any further visual adjustment inside the representation tool.

A visual check of the orientation of the sphere can be easily performed in the representation tool; the sphere is scaled from its centre till it envelopes the entire mesh model of the site. Placing the perspective point of view on the centre of the sphere, the visualization of the textured mesh model of the site showed a good correspondence with the panoramic image.

In the following step the statue of Zeus was placed inside the model of the ruins of the sanctuary, according to the location proposed by archaeology scholars.

The coordinate of the point of view of the nodal images, that make the panoramic image of the site, and the contextualization of the statue in the sanctuary, allowed to measure, on the 3D model, the distance of the point of view from the basement of the statue, and the height of the point of view from the floor of the porch. These measures were used to place the camera inside the porch of the museum Salinas and take a new set of images with the Nodal Ninja mechanical bracket. The position of these images was calculated once again with photogrammetric methods. The statue provided the reference to compare the model of the museum and the model of the site. At the end of the process the mismatch between the coordinates of the centres of the images used for the two panoramas resulted 14 cm, a value more than acceptable for the purposes of the experiment (Fig. 3).

The panoramic image of the site and the corresponding image taken at the archaeological museum resulted therefore aligned (Fig. 4).

The symmetric experiment, as mentioned above, aims at the Augmented Reality visualization of the statue of Zeus in the Sanctuary in Solunto. The AR platform Google ARCore has been used because its technology Persistent Cloud Anchors is capable of generating multi-users and persistent visual AR experiences.

ARCore uses SLAM (Simultaneous Localization And Mapping) algorithms to estimate the pose of the device and track its position in the real world. The SLAM technology integrates the data captured by the device's camera, processed with SfM techniques, with the data on velocity and orientation recorded by the IMU (Inertial Measurement Unit).

One of the features of SLAM processes is the ability to refine the mapping of the real scene in real time during the acquisition phase, so that the position of the camera and the position of the virtual objects placed in the scene is updated frame by frame.

This feature could result puzzling for visitors, since the adjustment of the position of virtual objects can demand relevant movements and rotations.

Anchors have been developed to fix this problem and provide a stable alignment between virtual objects and the real scene; an anchor is an invisible object that is placed in the real scene; the visual features of the area around the anchor are recorded during the AR session and support the permanent update of the position and orientation of the virtual object. Thus, both anchors and virtual objects result linked to the real scene.

Anchors can be used during a specific AR session, but they can as well be stored on the cloud to provide shared AR experiences, to allow more users to visualize the virtual objects at the same time and enjoy an interaction.

Anchors can be temporarily stored in the cloud for the creation of Real-time collaborative experiences; Persistent Cloud Anchors allow the permanent storage of anchors and thus allows to retrieve the AR scene at a later stage.

In this research Cloud Anchors API have been used for the implementation of an AR App capable of allowing multiple users at different times to visualize the statue of Zeus in its original location with a standard mobile device.

The access point for the activation of the AR experience is the information panel located just in front of the sanctuary area. For this purpose, the laser scanning survey of the sanctuary included this panel and a temporary marker has been placed at its barycentre. It was therefore possible to place the anchor at the barycentre of the panel and then refer the position of the statue to the anchor.

The position of the anchor and the storage on the cloud have been managed with a dedicated app developed with Unity and with the multi-platform framework AR Foundation; the additional package ARCore extensions allowed to manage the Cloud Anchors technology inside Unity.

The application is capable of detecting and associate a plane to the information panel; once the barycentre of this plane has been detected, the position of the anchor is fixed by simply tapping the display (Fig. 5).




Fig. 5. Creation of the anchor at the sanctuary.



Fig. 6. AR visualization of the statue of Zeus.

In the following step the AR developer will perform the acquisition of the visual features of the area around the anchor by simply framing this area with the device's camera.

The movements of the camera has to be slow; a graphic on the display of the mobile device will show the quality of the captured data that will be used for the implementation of a 3D feature map of the area around the anchor.

This map is finally stored on the ARCore Cloud Anchor service and the Anchor is assigned an ID. This ID will allow to retrieve the Anchor, and the digital object linked to the anchor, from a different app dedicated to final users.

Once the ID of the Anchor associated to the panel has been retrieved, choosing the ID from a list or with the aid of a QR code, the user is requested to simply frame for one or two seconds the information panel.

The image framed by the user's device is automatically uploaded by the ARCore Cloud Anchor service (an Internet connection is needed) that almost in real time will provide the solution of the anchor, i.e. the detection of the link between the anchor and the information panel.

The whole process, computed in less then one second, allows to position the statue of Zeus in its original location. From now on the user, thanks to the motion tracking processes based on the SLAM technology, will be free to move in the sanctuary and observe the statue from any point of view (Fig. 6).

## Conclusion

The research aimed at testing the use of panoramic images and AR tools for the creation of a virtuous link between archaeological sites and museums.

The experiment on the AR on-site visualization of the statue of Zeus has verified the efficacy of the Persistent Cloud Anchors technology of Google's ARCore platform in supporting the implementation of an AR app for the visualization of Cultural Heritage artefacts that needs to be accessible to more users at the same time and easily retrieved at each session.

The experimented solution, based on a system that allows the storage of data on the cloud, demands a not consuming internet connection, strictly limited to the download of the data needed for the solution of the anchors.

If AR successfully brought the exhibited statue into the site, panoramic images were used for the symmetric connection that brings the site inside the museum. Panoramic images are affected by many limitations when compared to AR solution, but they have the potential of documenting the astonishing landscape of archaeological sites.

The alignment between the panoramic image of the site and the similar image in the museum has been processed with SfM photogrammetric tools. The visitor at the museum, standing in front of the statue of Zeus, close to a point that could be marked by a simple tile, can overlay the vision of the statue with the vision of the sanctuary and, turning around itself, watch the landscape of Solunto, with the Mediterranean flora and the sea.

#### Notes

[1] The authors contributed to the research as follows: Marco Geraci developed the survey of the statue; Mirco Cannella and Fabrizio Agnello cared the survey on site; Fabrizio Agnello cared the experiment on panoramic images; Mirco Cannella cared the development of the app for the AR visualization on site of the statue.

[2] "...al cominciar dell'autunno del 1825 i villici circostanti, allettati da' piccoli guadagni ritratti da alcuni oggetti rivenuti fra queste rovine, invogliaronsi ad imprendere scava menti di maggior importanza (...) Allora appunto fecesi l'acquisto prezioso (Tav. III) di una statua semicolossale, che riunita ed opportunamente restaurata dal nostro valentissimo professor di scultura il Villareale, forma uno degli oggetti di miglior pregio, che adornan presentemente il nostro nascente museo" (Lo Faso, 1831, p.8.)

[3] The photogrammetric processing of panoramic images has been realized with Agisoft Metashape.

#### References

Beraldin Jean Angelo, Valzano Virginia, Bandiera Adriana (2007). The Metopes of Selinunte: Presentation of the Interactive CDROM. In *Proceedings of the XXI International Symposium CIPA 2007, AntiCIPAting the Future of the Cultural Past*, I, Athens, 2007, pp. 123-128.

Bertocci Stefano, Arrighetti Andrea, Valzano Virginia, Bartolomei Cristiana (eds.) (2015). *Survey and documentation for archaeology. A special issue of SCIRES-IT*, 5(2), 2015.

Cannella Mirco (2019). The Augmented Reality as an Instrument for the Representation/Visualization of Architecture. In *Proceedings of the 1st International and Interdisciplinary Conference on Digital Environments for Education, Arts and Heritage*, I. Cham: Springer, pp. 336-344.

Debevec Paul, Emerson Brian, Hawkins Tim, Jones Andrew, Martinez Philippe, Tchou Chris, Yun Nathan (2003). Digital reunification of the Parthenon and its sculptures. In *VAST 03 The 4th International Symposium on Virtual Reality, Archaeology and Intelligent Cultural Heritage*, pp. 41-50.

Gabellone Francesco (2006). Hand Made 3D Modelling for the Reconstructive Study of Temple C in Selinunte: Preliminary Results. In *Proceedings of the 4th Eurographics Italian Chapter Conference*, pp. 151-157.

Gabellone Francesco, Ferrari Ivan, Giuri Francesco, Caruso Fabio (2015). Nuove proposte ricostruttive per una rilettura critica della documentazione archeologica su Siracusa in età greca. In *VAR, Virtual Archaeology Review*, 6 (11), 2015, pp. 115-121.

Landrieu Jeremie, Père Cristophe, Rollier Juliette, Castandet Stephanie, Schotte Guillaume (2012). Digital rebirth of the greatest church of Cluny Maior Ecclesia: from optronic surveys to real time use of the digital model. In *International Archives of the Photogrammetry Remote Sensing and Spatial Information Sciences*, XXXVIII-5/W16, 2012, pp. 31-37.

Lo Faso Pietrasanta Domenico (1831). *Cenni su gli avanzi dell'antica Solunto*. Palermo.

Palma Valerio, Spallone Roberta, Vitali Marco (2019). Augmented Turin Baroque Atria: AR Experiences for Enhancing Cultural Heritage. In *International archives of the photogrammetry, remote sensing and spatial Information sciences*, XLII (W9), 2019, pp. 557-564.

Reitmayr Gerhard, Drummond Thomas William (2006). Going out: Robust model-based tracking for outdoor augmented reality. In *Proceedings of the 2006 IEEE/ACM International Symposium on Mixed and Augmented Reality*, pp. 109-118.

Torresani Alessandro, Rigon Simone, Farella Elisa Mariarosaria, Menna Fabio, Remondino Fabio (2021). Unveiling large-scale historical contents with V-Slam and markerless mobile AR solutions. In *International Archives of the Photogrammetry, Remote Sensing and Spatial Information Sciences*, XLVI-M-1-2021, 2021, pp. 761-768.

Tusa Cutroni Aldina, Italia Antonella, Lima Daniela, Tusa Vincenzo (1994). *Solunto*. Roma: Istituto Poligrafico e Zecca dello Stato.

#### Authors

Fabrizio Agnello, Dept. of Architecture, University of Palermo, fabrizio.agnello@unipa.it

Mirco Cannella, Dept. of Architecture, University of Palermo, mirco.cannella@unipa.it

Marco Geraci, Dept. of Architecture, University of Palermo, marcorosario.geraci@community.unipa.it